

WELCOME

Township of King TRANSPORTATION MASTER PLAN

Public Information Centre

King City

Tuesday, October 1, 2019 6:00 pm – 8:00 pm

King City Arena,
Upstairs Hall
25 Doctors Lane, King City, ON
L7B 1G2

Nobleton

Wednesday, October 2, 2019 6:00 pm – 8:00 pm

Nobleton Community Hall,
Downstairs Hall
19 Old King Road, Nobleton, ON
LOG 1N0

Schomberg

Tuesday, October 8, 2019 6:00 pm – 8:00 pm

Trisan Centre,
Multi-Purpose Room A
25 Dillane Drive, Schomberg, ON
LOG 1T0



WHAT IS THE TOWNSHIP OF KING TRANSPORTATION MASTER PLAN?

A Transportation Master Plan (TMP) is...



The Municipal Class EA Process

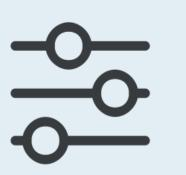
The TMP is being completed consistent with approach 1 of the Municipal Class EA (MCEA) Master Planning process. Phases 1 and 2 of the MCEA process will be completed including:

Identification of problem / opportunity statement

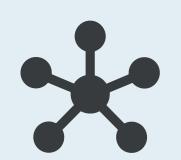


Why Update the TMP?






Provide options for how people get around



Support goals for a vibrant and connected community




Accommodate future generation needs



Enhance the quality of life for people who live, work and play in the Township

Evaluation of alternatives



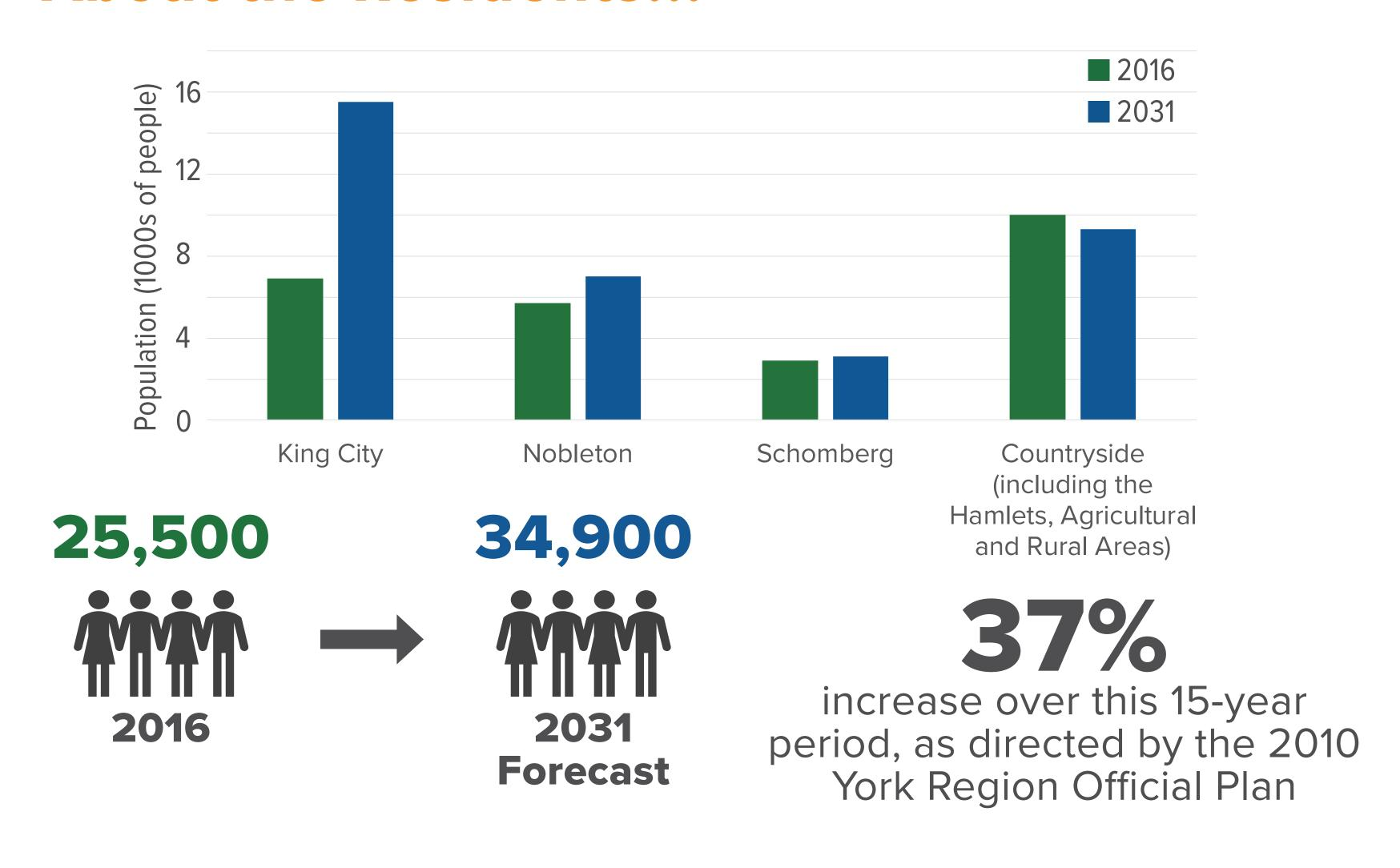


Selection of preferred alternatives

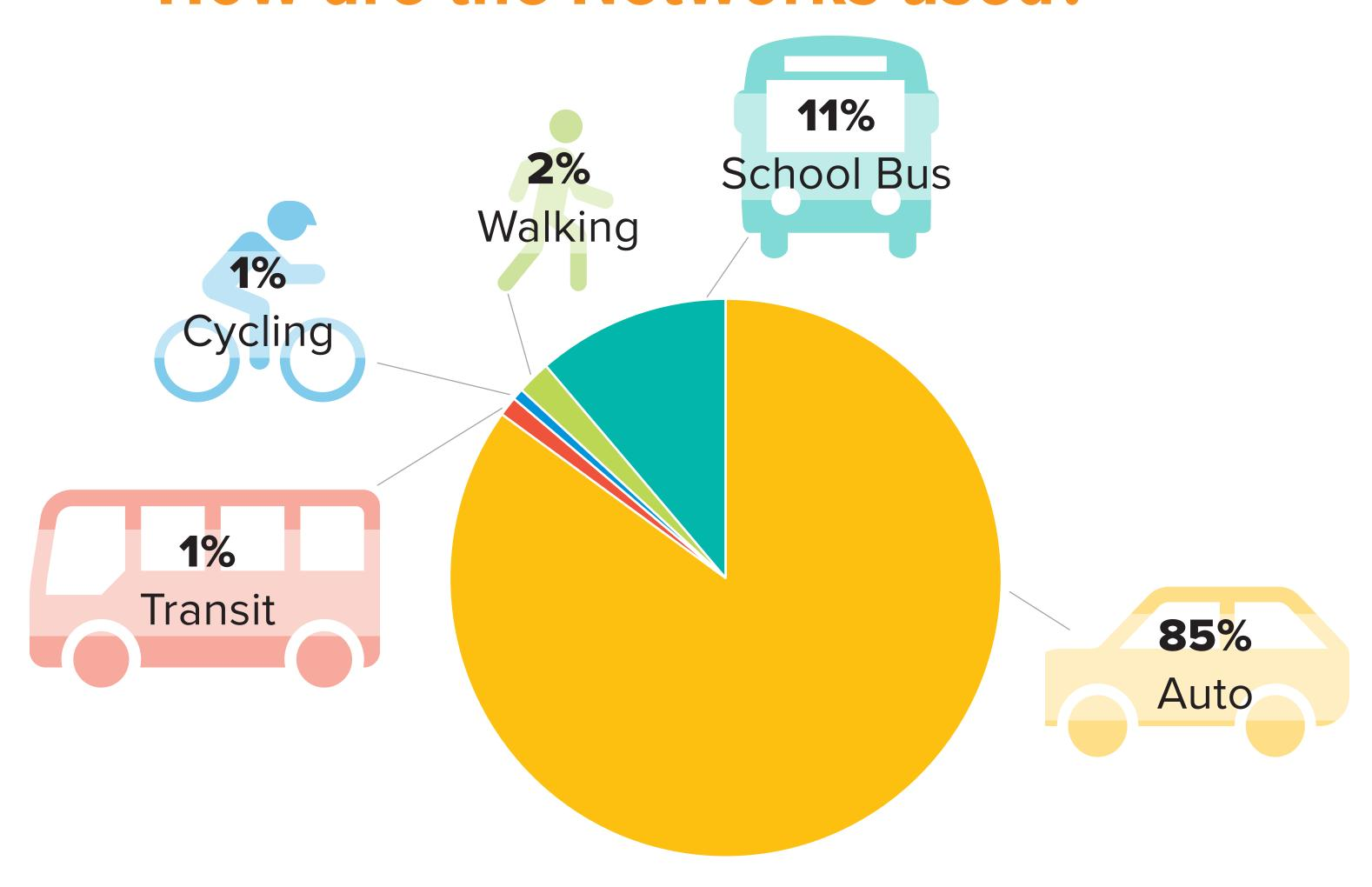


EXISTING CONDITIONS

About the Residents...



How are the Networks used?



Existing Transportation Conditions

Transit

The Township does not currently operate its own transit system. Existing regional and inter-regional transportation networks are facilitated by **York Region Transit (YRT) and GO Transit**, including trains and buses.

Walking & Cycling

There are over **300 km** of existing active transportation facilities including:

- » Off-road multi-use trails
- » Sidewalks
- » Signed routes
- » Paved shoulders
- » Bike lanes

Roads

The Township does not have an existing road classification hierarchy. Roads are currently categorized as:

- » Provincial Highway / Freeway
- » Regional Road
- » Township Rural Road
- » Township Urban Road

MOVING KING TOWNSHIP FORWARD

King Township envisions...

active transportation facilities, transit routes and roads that support the **growth of vibrant communities** and **enhance the quality of life** for residents. The multi-modal
transportation network should provide mobility and connectivity that is **sustainable**, **accessible and affordable** for residents of all ages and abilities.

How to Shape King Township Forward

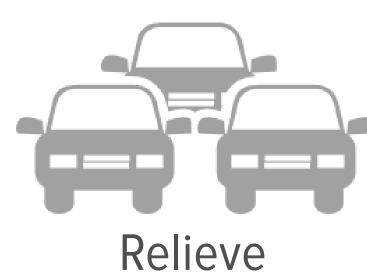
Does the transportation alternative...



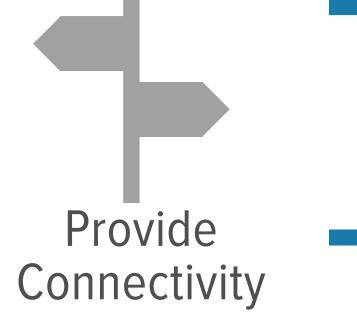








Congestion



Three groups of alternative solutions were identified:

Do Nothing

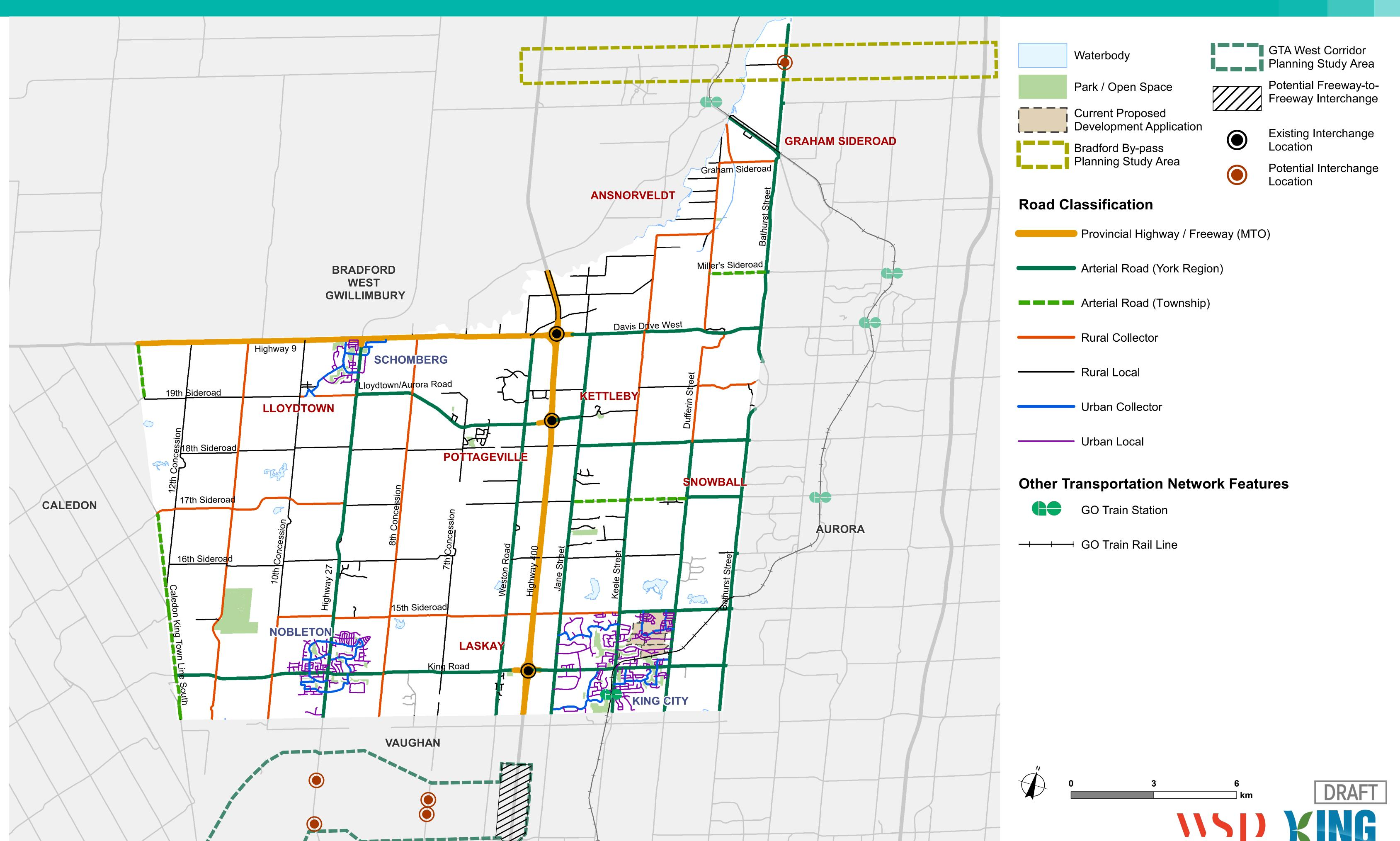
1. Construct only what is currently funded and then stop all further investment in transportation

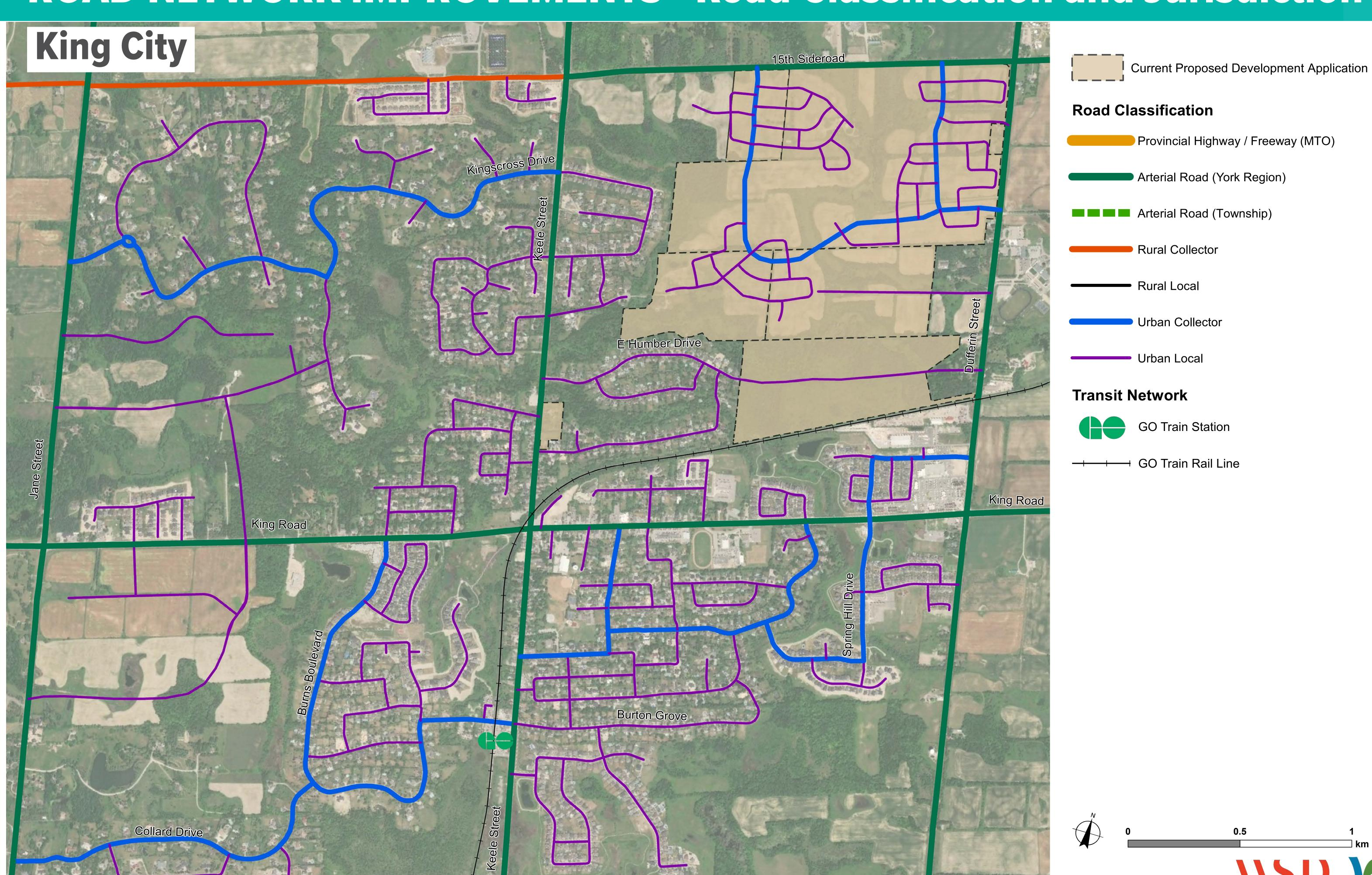
2015 TMP


 All projects recommended in the 2015 King Transportation Master Plan (TMP)

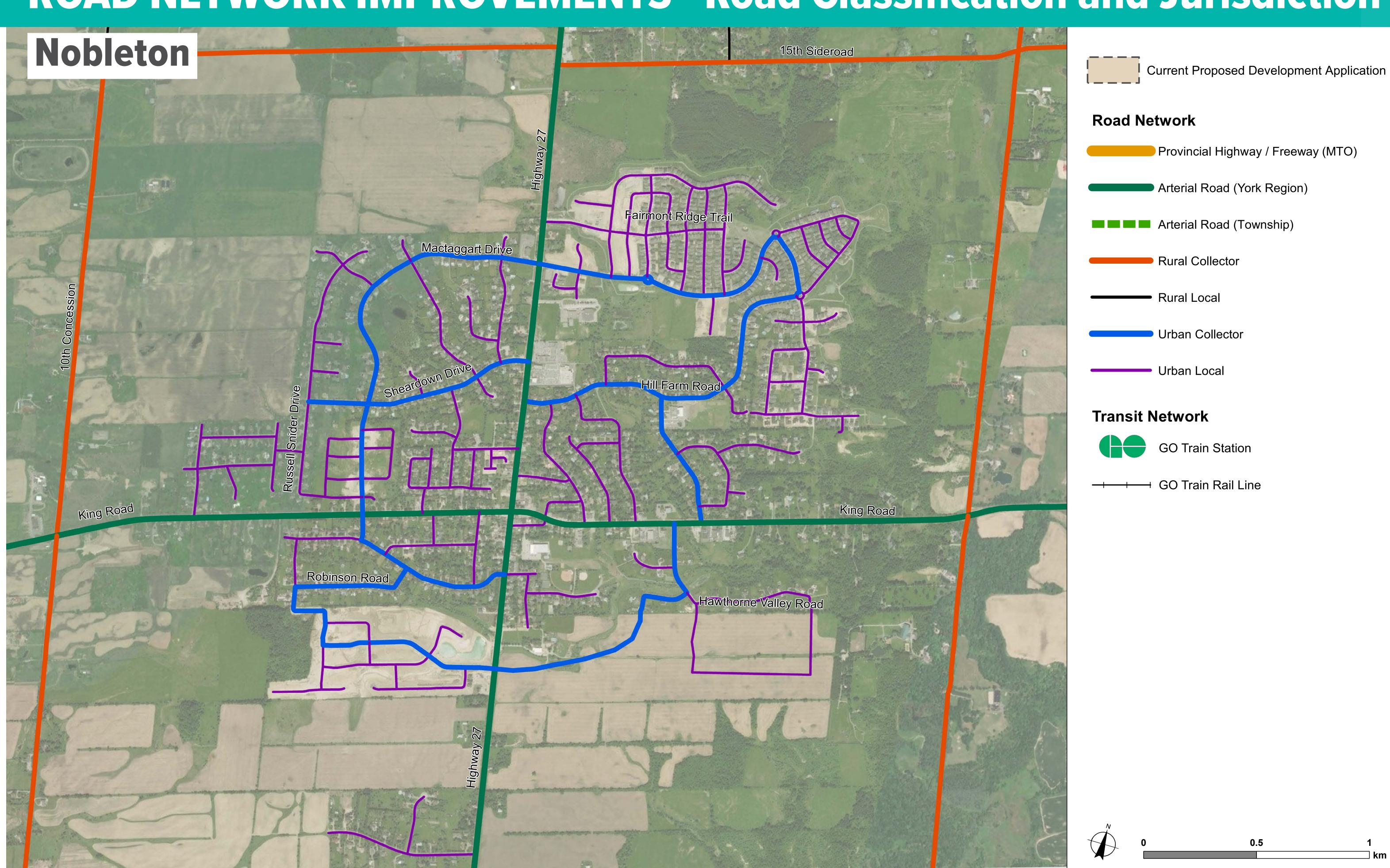
2019 TMP Update

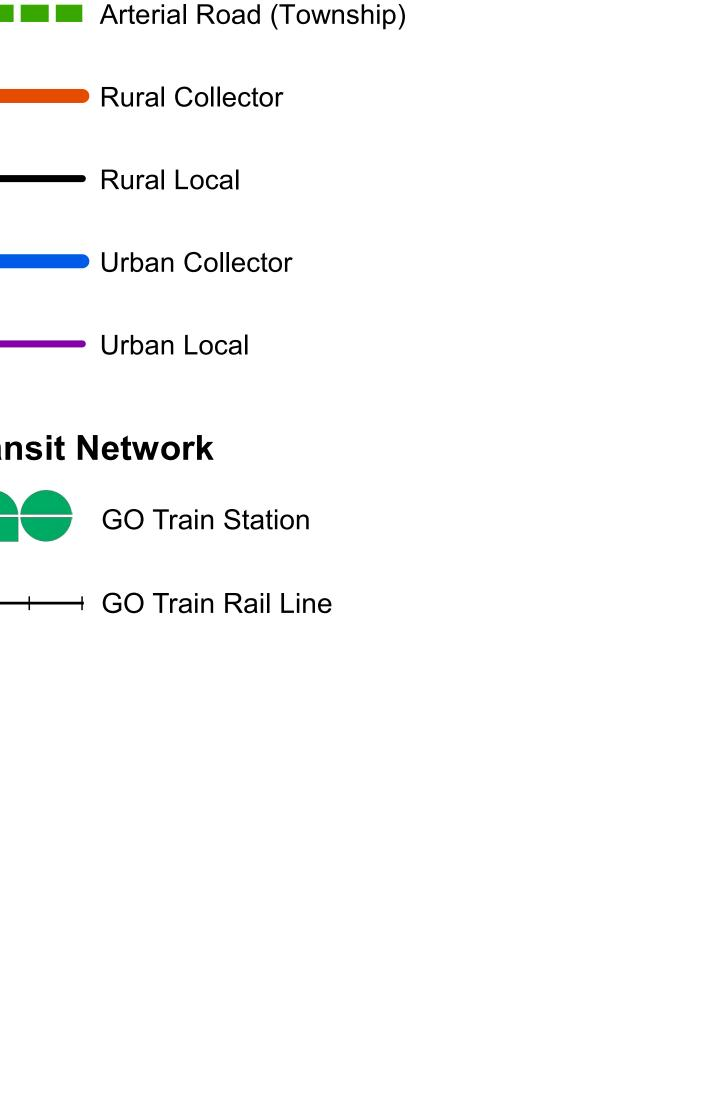
3. 2015 projects and new projects



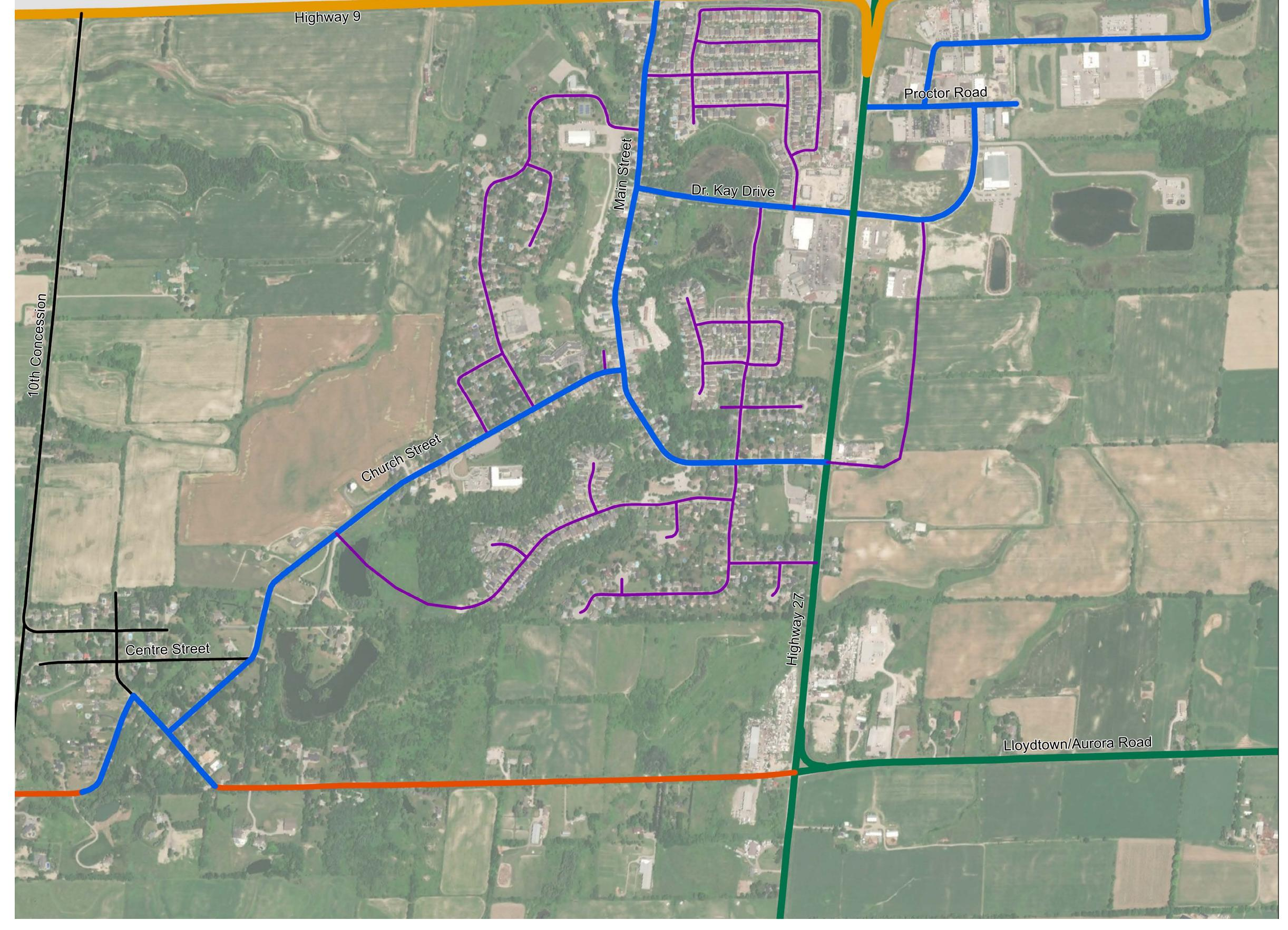


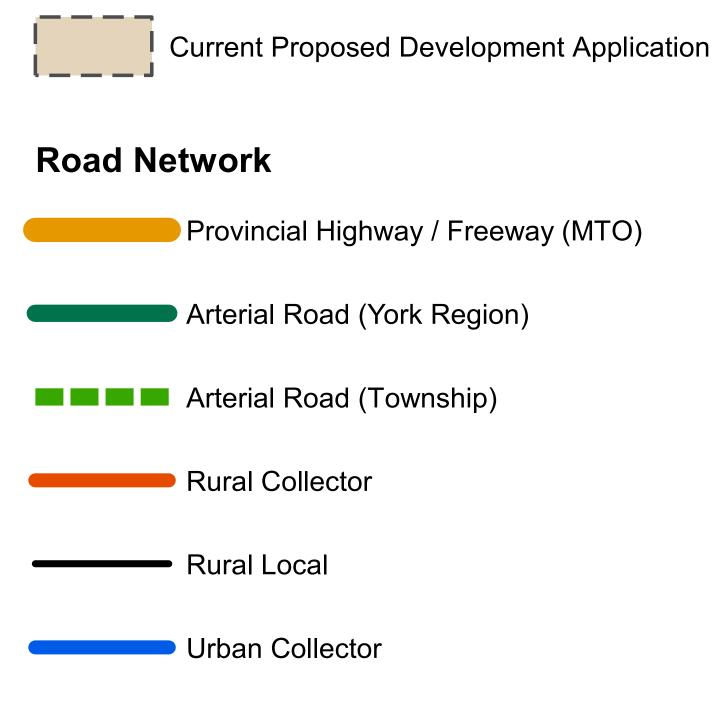







Schomberg and Lloydtown





Transit Network

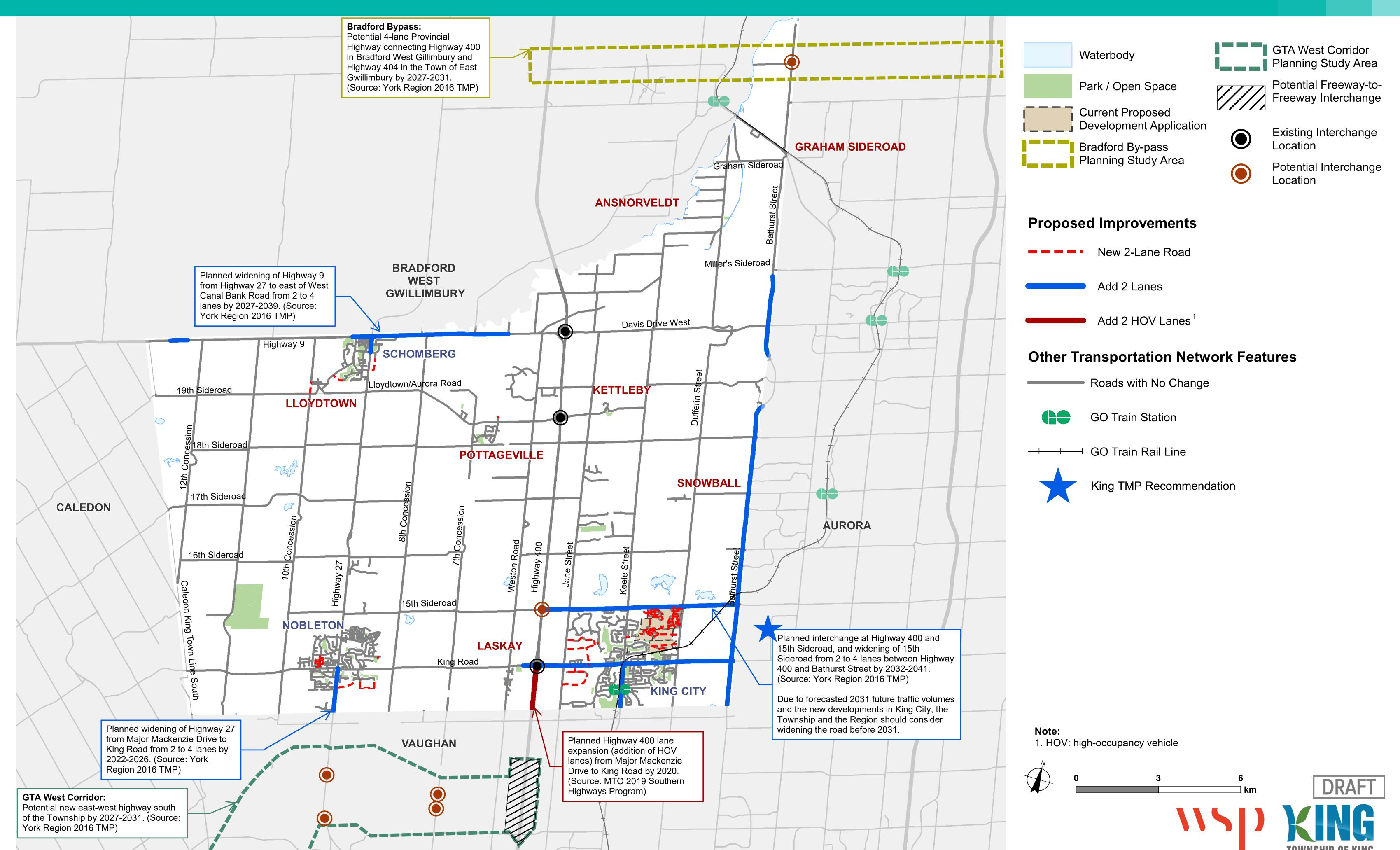


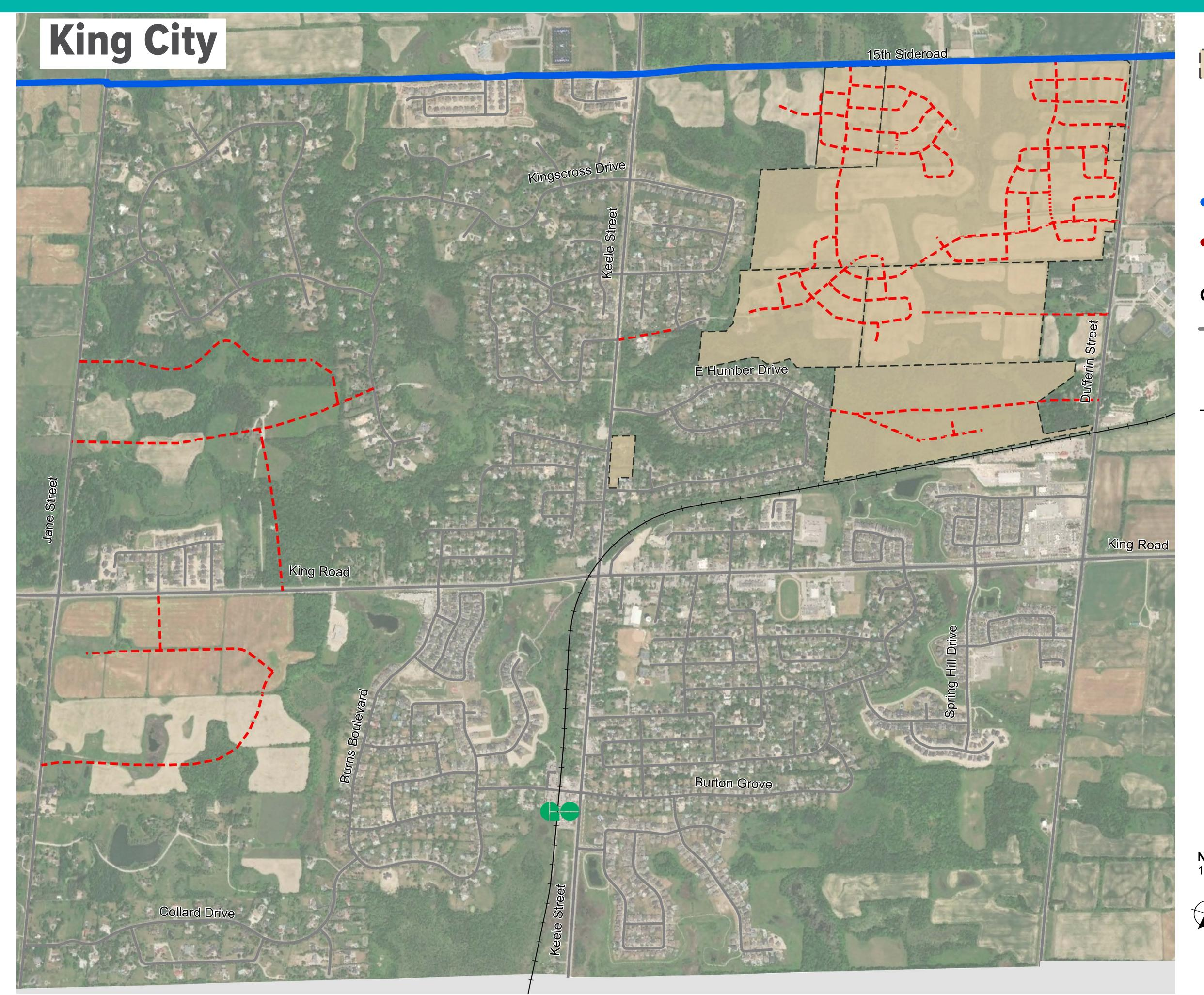
Urban Local

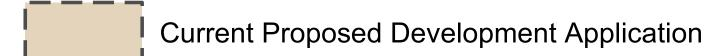
→ GO Train Rail Line











Proposed Improvements

New 2-Lane Road

Add 2 Lanes

Add 2 HOV Lanes¹

Other Transportation Network Features


Roads with No Change

GO Train Station

─────── GO Train Rail Line

Note:1. HOV: high-occupancy vehicle









Proposed Improvements

■ ■ ■ ■ New 2-Lane Road

Add 2 Lanes

Add 2 HOV Lanes¹

Other Transportation Network Features

Roads with No Change


GO Train Station

→ → → GO Train Rail Line

Note:

1. HOV: high-occupancy vehicle





Schomberg and Lloydtown





Current Proposed Development Application

Proposed Improvements

New 2-Lane Road

Add 2 Lanes

Add 2 HOV Lanes¹

Other Transportation Network Features

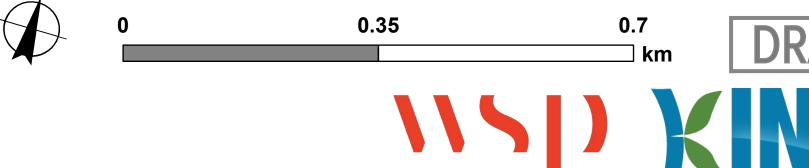
Roads with No Change

GO Train Station

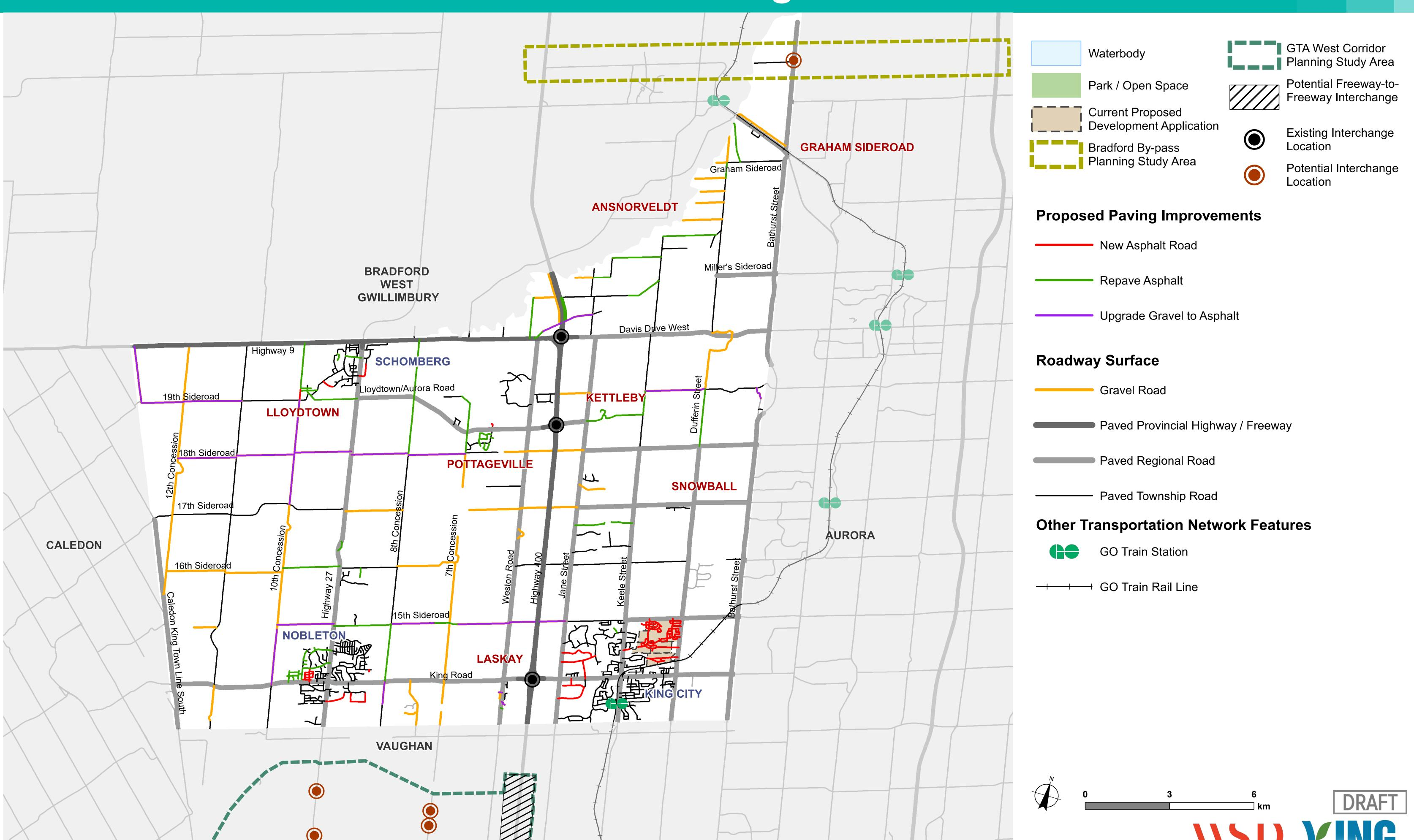
------ GO Train Rail Line

Note:

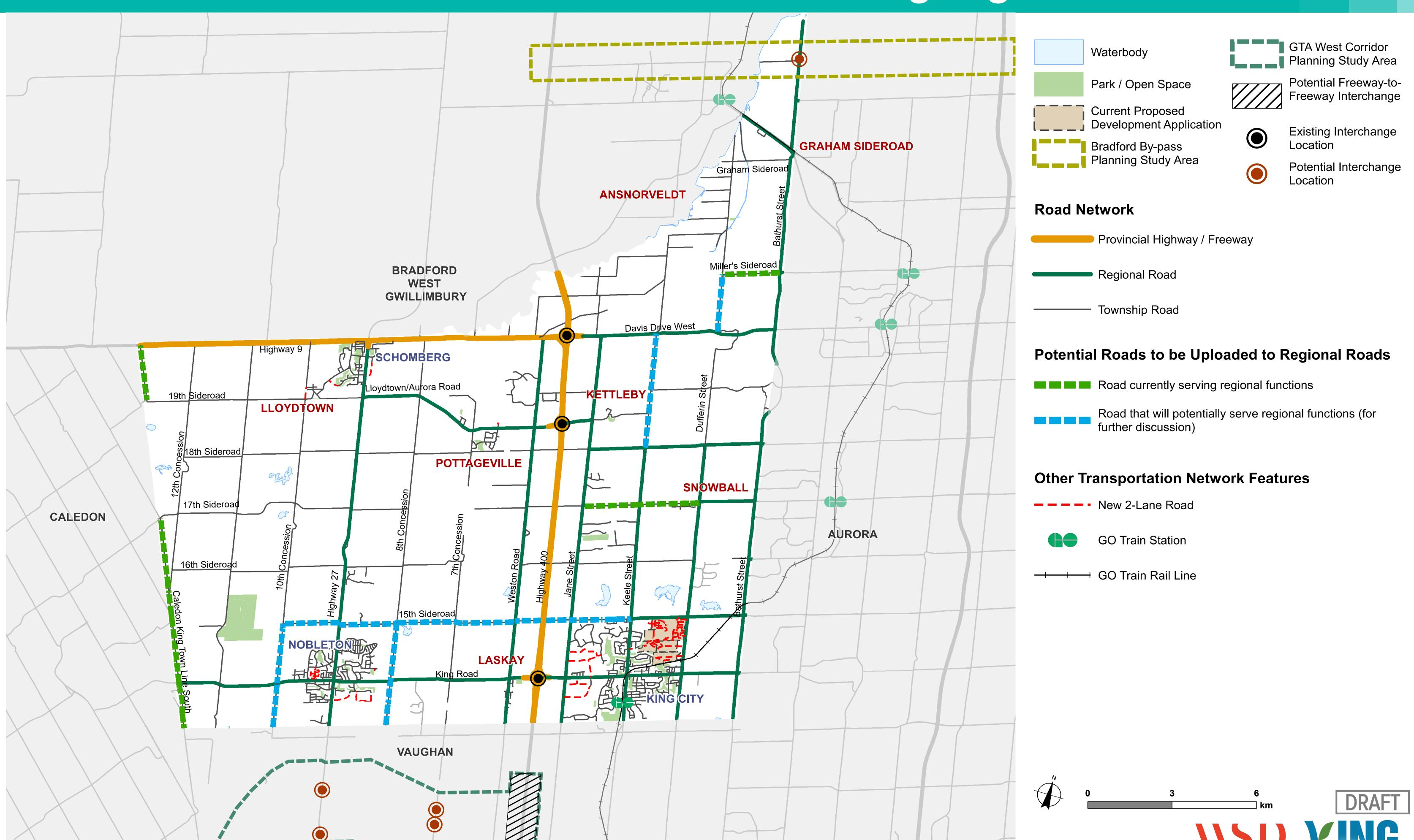
1. HOV: high-occupancy vehicle



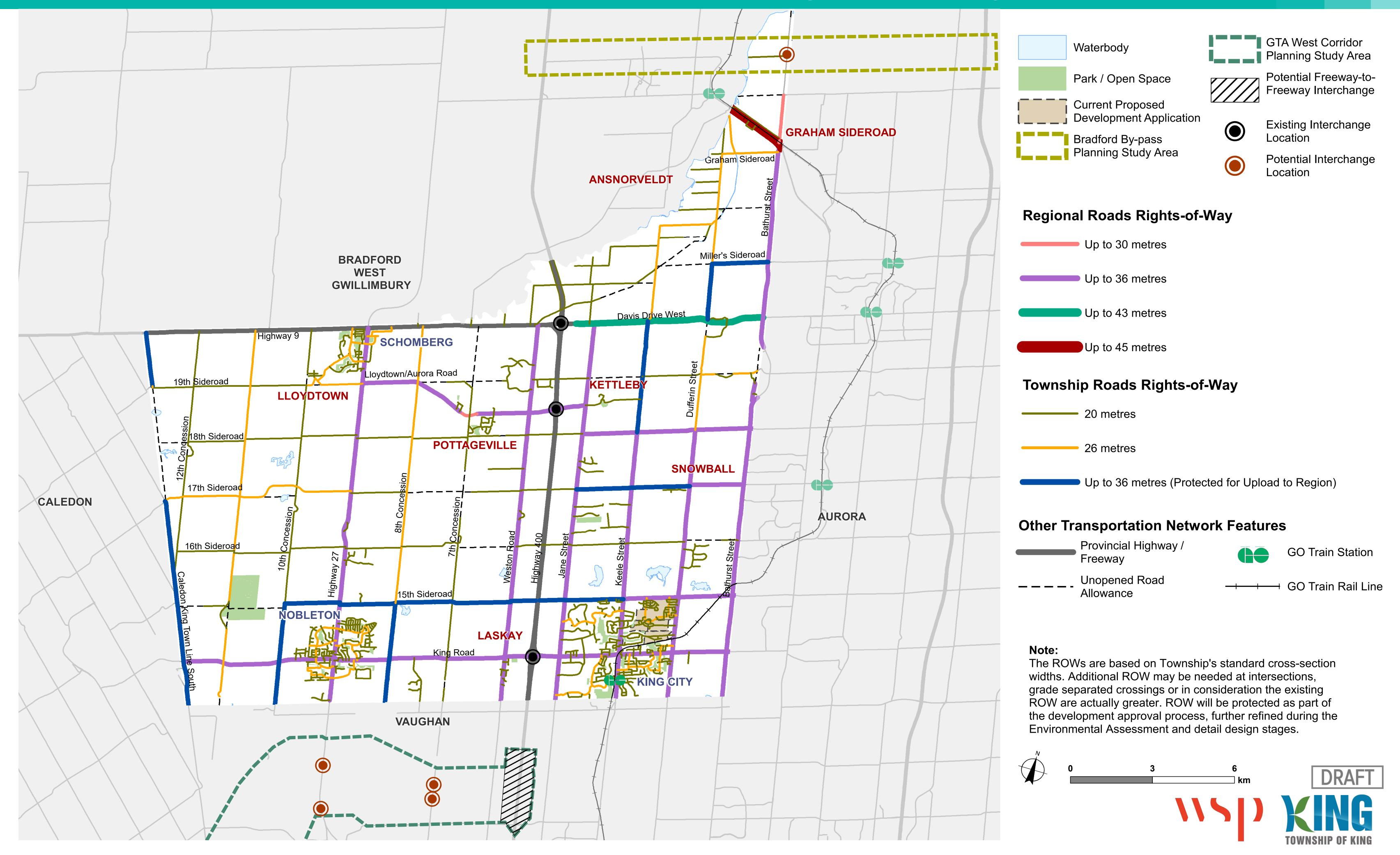
ROAD NETWORK IMPROVEMENTS - Paving Plan



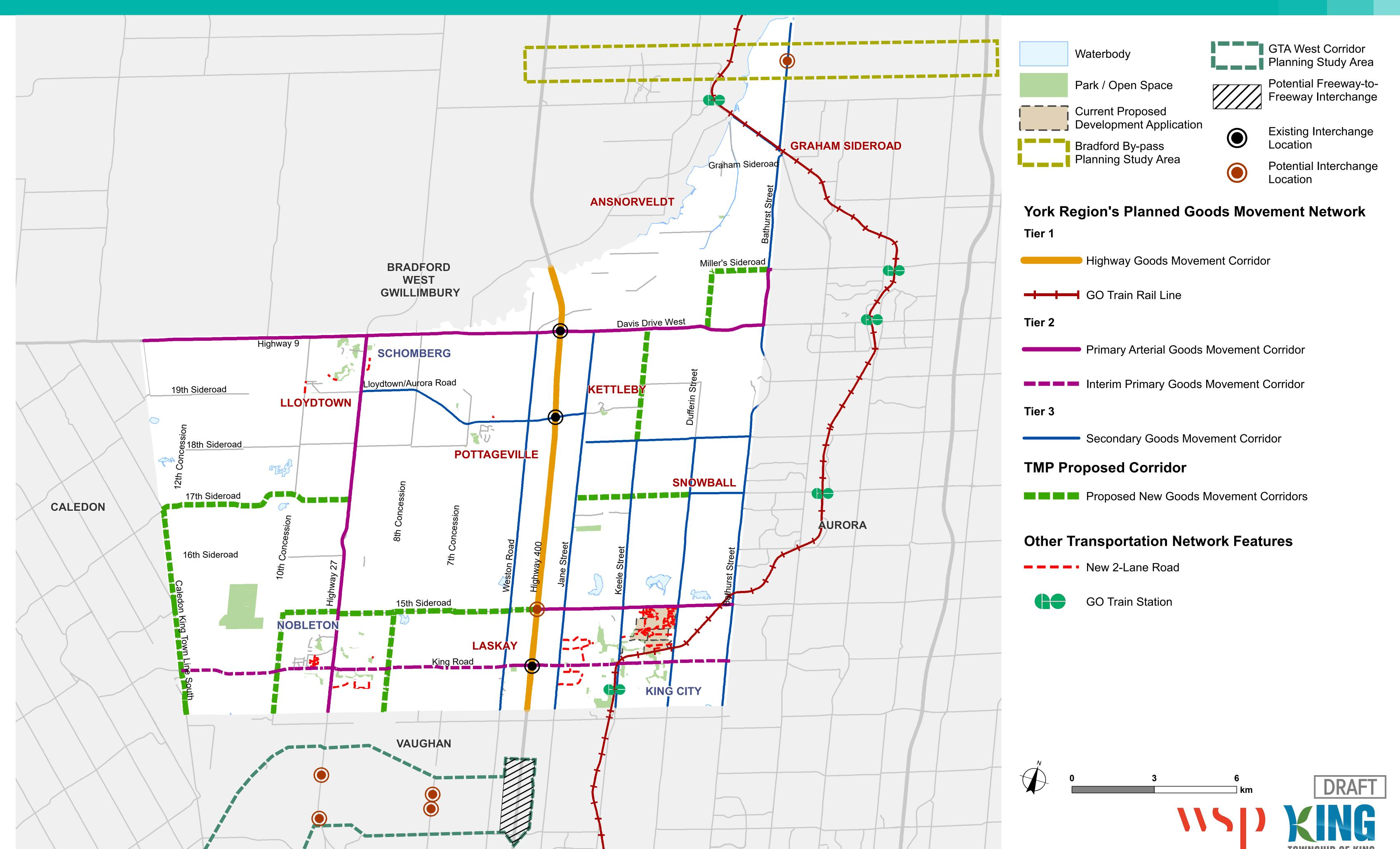
ROAD NETWORK IMPROVEMENTS - Roads Serving Regional Functions

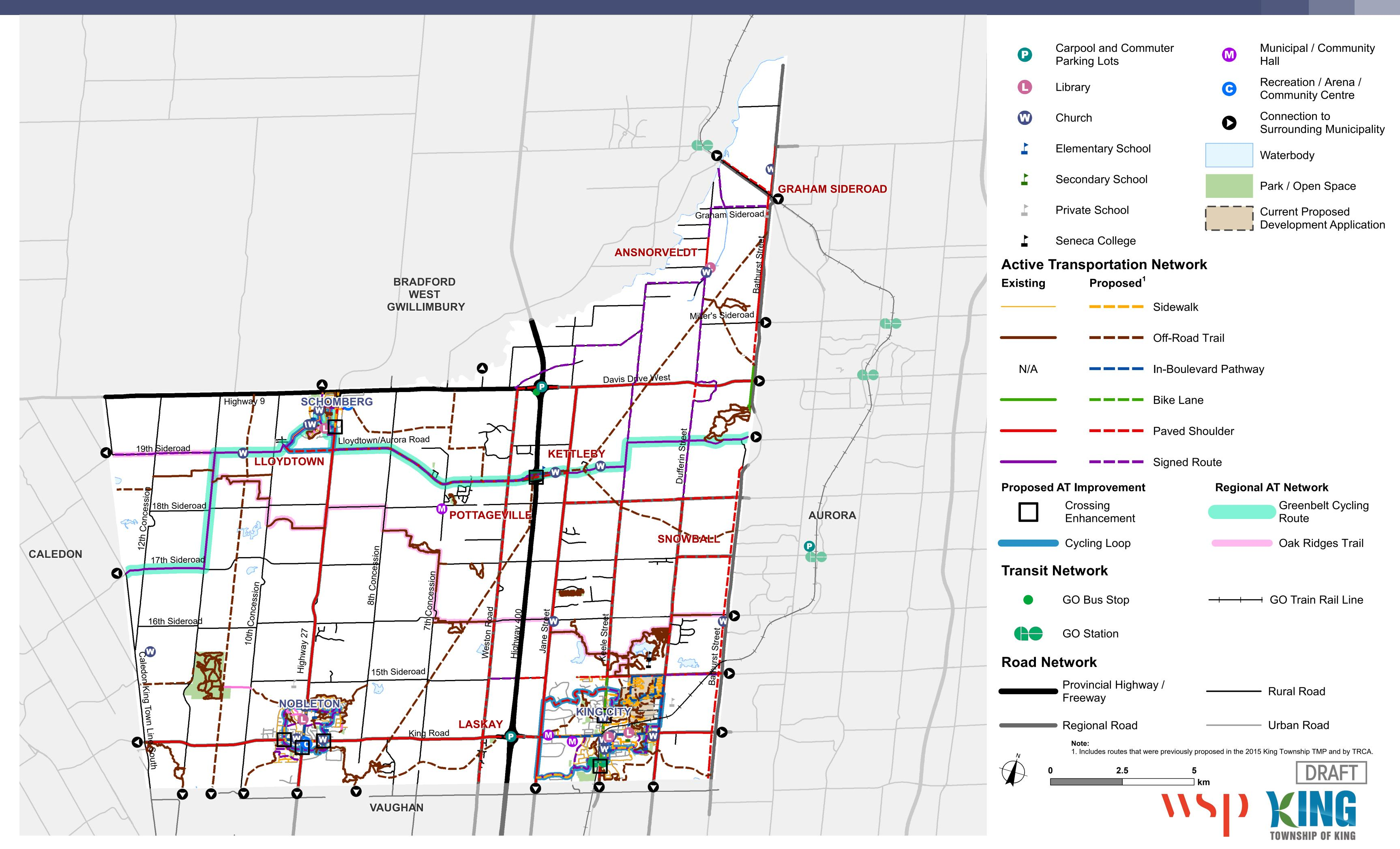


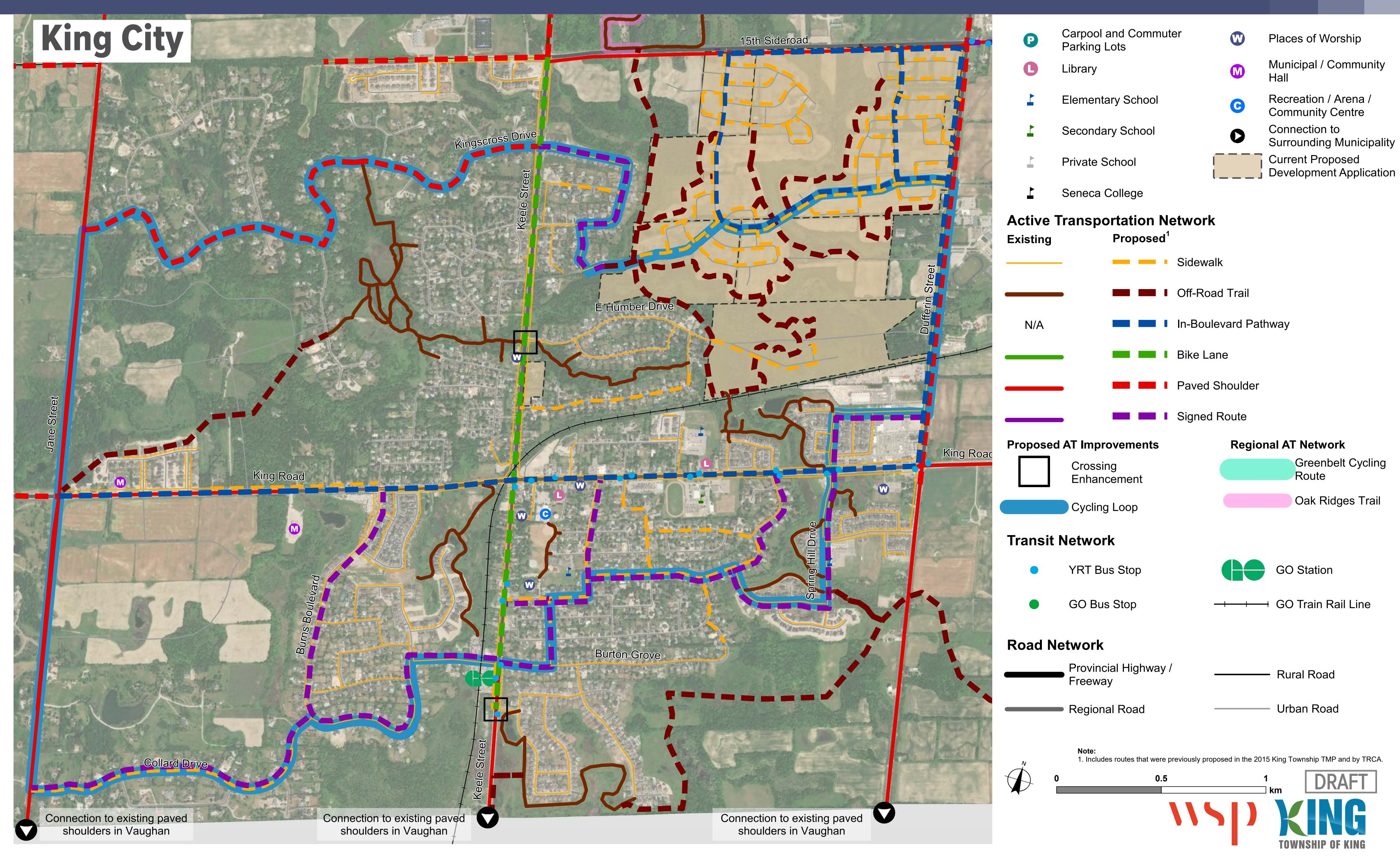
ROAD NETWORK IMPROVEMENTS - 2031 Rights-of-Way Network

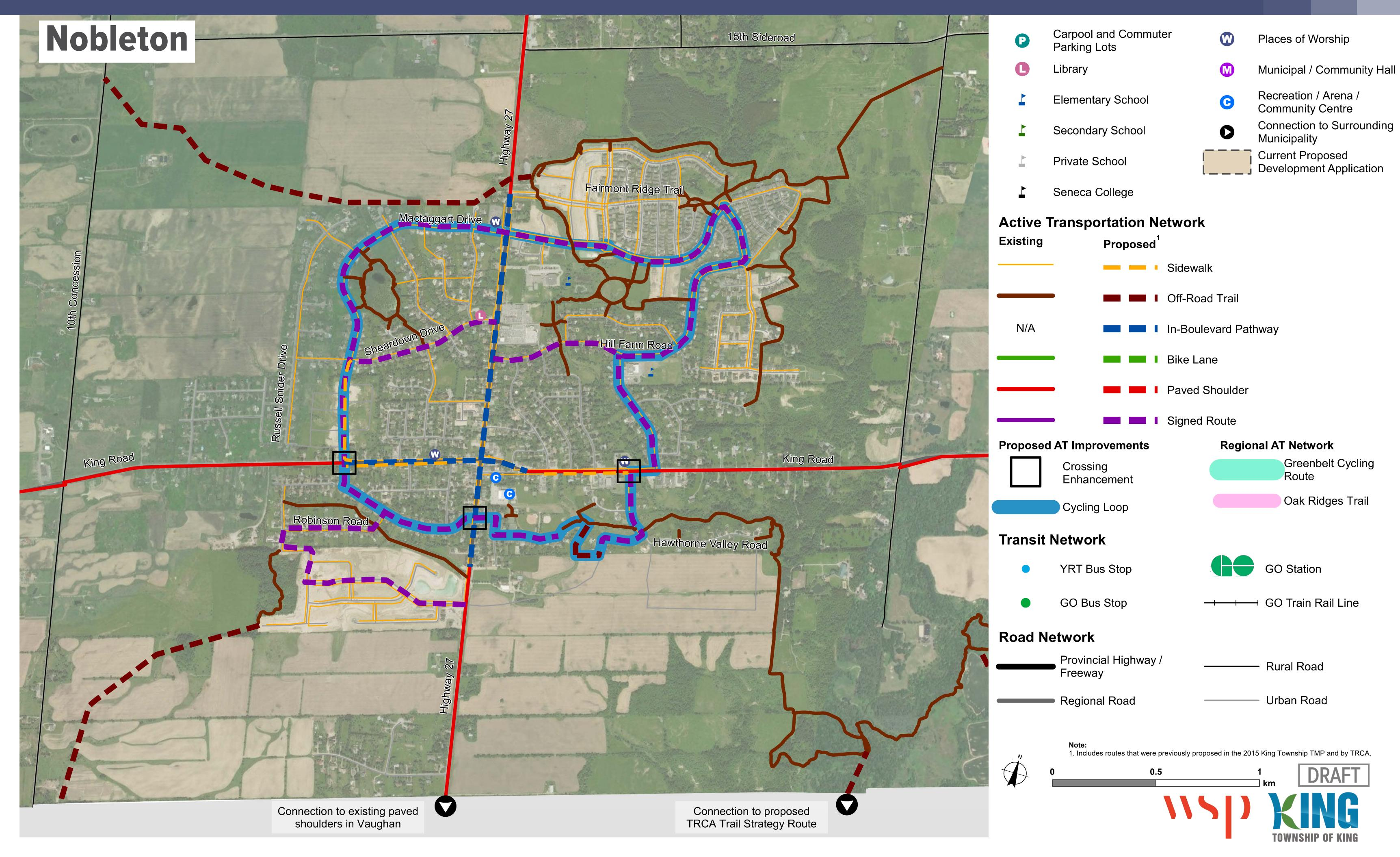


ROAD NETWORK IMPROVEMENTS - Goods Movement Network

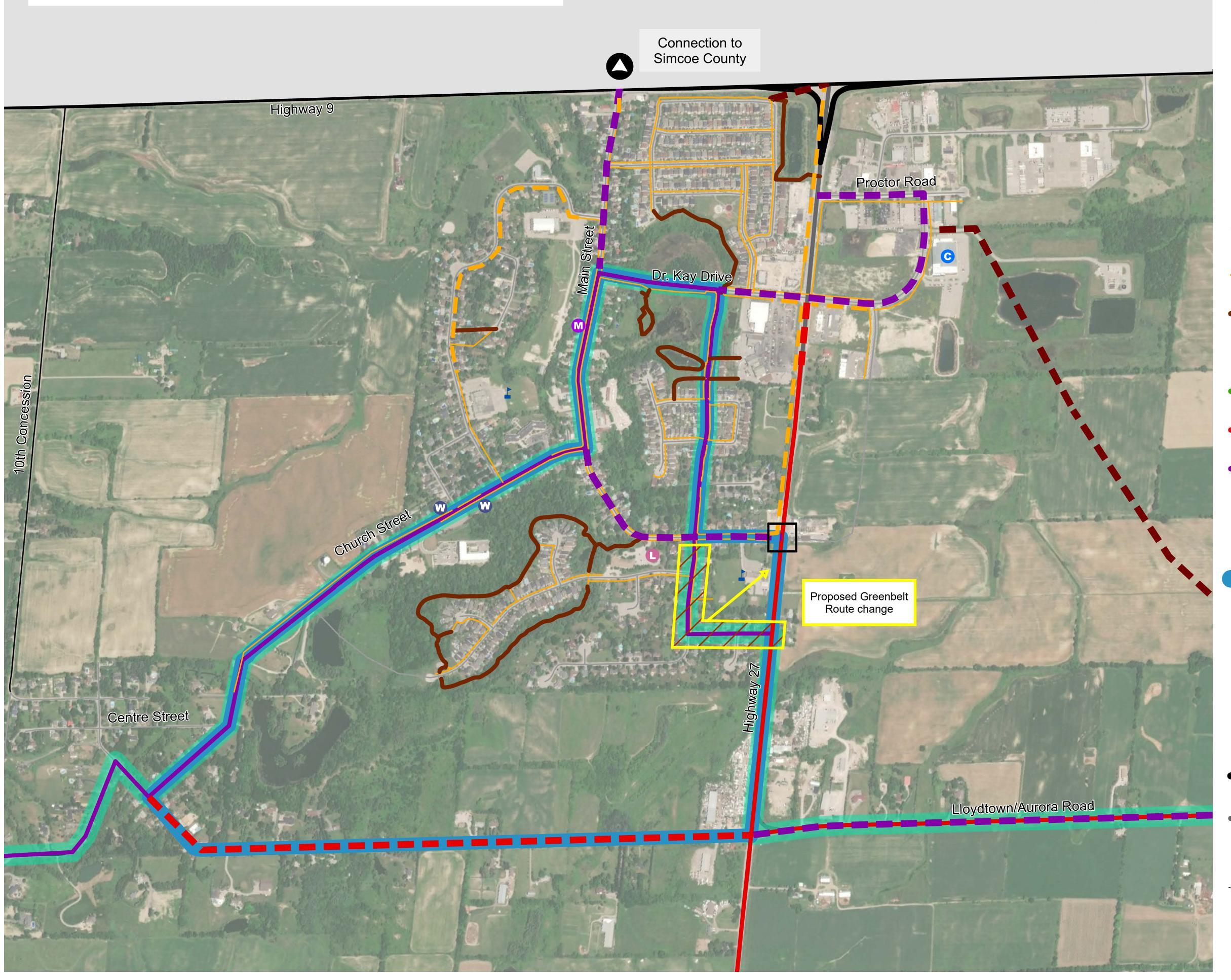








Schomberg and Lloydtown



- Carpool and Commuter Parking Lots
- Library
- Elementary School
- Secondary School
- Private School
- Seneca College


- W Places of Worship
- Municipal / Community
 Hall
- Community Centre
- Connection to Surrounding Municipality
- Current Proposed

 Development Application

Active Transportation Network



Crossing Enhancement



Cycling Loop

Regional AT Network

Greenbelt Cycling Route



Transit Network

YRT Bus Stop



GO Station

GO Bus Stop

→ → → GO Train Rail Line

Road Network

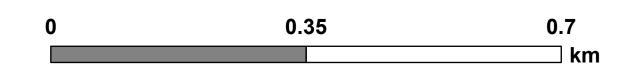


——— Rural Road

Regional Road

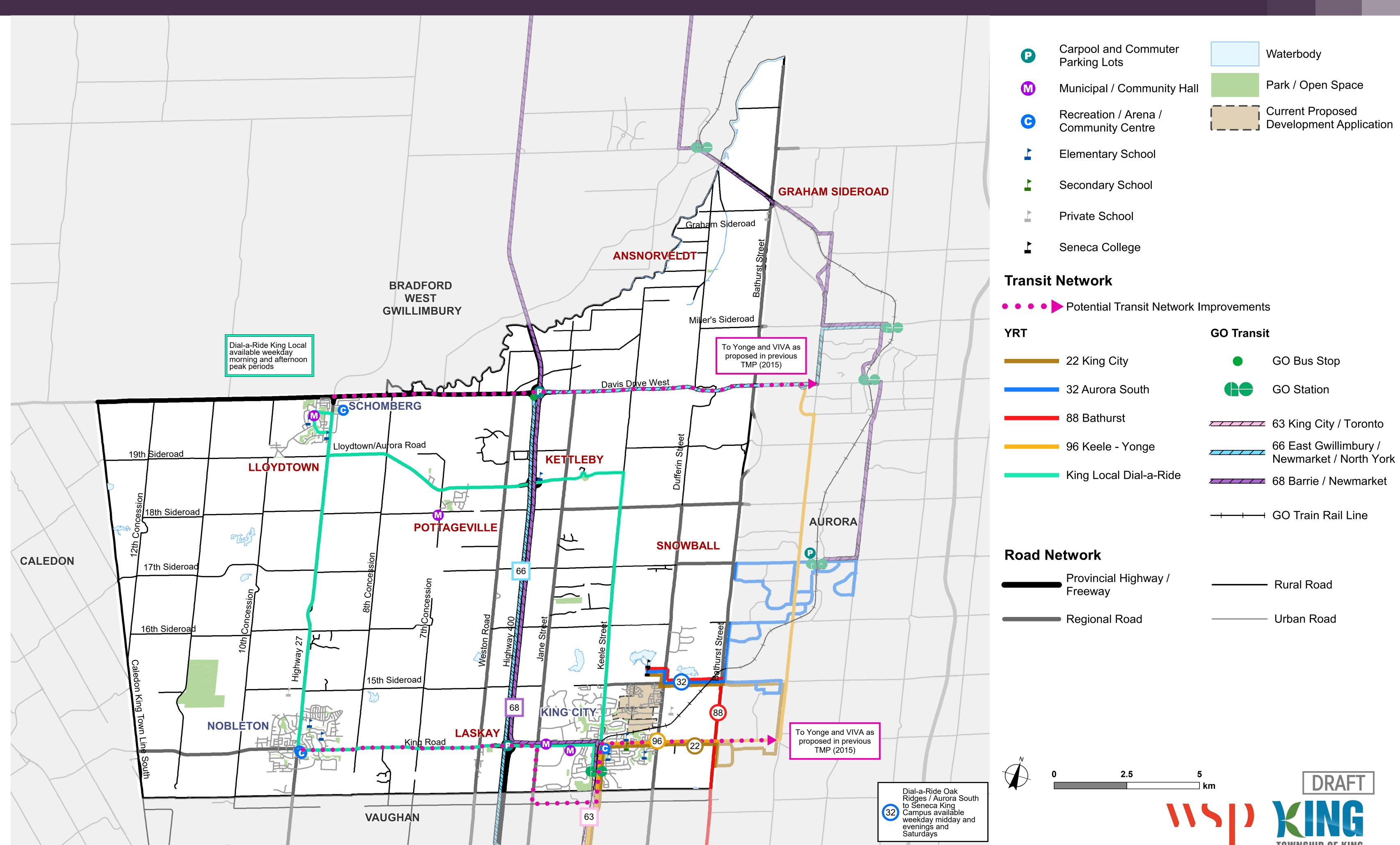
——— Urban Road

Note:
1. Includes routes that were previously proposed in the 2015 King Township TMP and by TRCA.





TRANSIT NETWORK IMPROVEMENTS



NEXT STEPS

Thank you for participating in and contributing to the King Township Transportation Master Plan!





Project Information and Updates

Please visit the following website for more information about the Transportation Master Plan:

tmp.king.ca

Contact Information

Additional information, inquiries and comments may be submitted to the Township's Engineering and Public Works Department:

WHATS NEXT FOR KING'S TMP?

- 1. Summarize and process the input received
 - Please provide comments by Friday October 18, 2019
- 2. Identify potential transportation alternatives
- 3. **Prepare** recommendations
- 4. **Present** to Council

Peter Angelo

Director of Engineering, Public Works & Building t: 905.883.5321 x 4076 e: pangelo@king.ca

David Van Veen

Senior Project Manager t: 905.883.5321 x 4056 e: dvanveen@king.ca